

USE REGULATIONS				
Ibn Abbas	LEGEND:  Policy plan plot  Cadastral plot  MUR Mixed Use Residential  CF Community Facilities  Build to line			
5180001 G+4 4.0 G+4	Setback for main building Setback for main building upper floors Active frontage Pedestrian access  Main vehicular entrance			
G+4 4.0 G+3 3.2 2.7 5180020 5180022 5180017	Pedestrian connection  Existing building  Arcade  Main Building (Illustration)			
Al Nuho	Podium  Note: If there is discrepancy,use Policy Plan plot (not cadastral plot)			

Zoning Category		Commercial Mixed Use Commercial		Mixed Use Residential	Residential	
Zoning Code		СОМ	MUC	MUR	RES	
Minimum	n required number of use type*	1	2	2	1	
	Commercial:	V	<b>√</b> **	✓	*	
Use Type	Residential (Flats, Apartments)	*	✓	*	<b></b>	
per Zoning Category	Hospitality (Hotels, Serviced Apartments)	✓	✓	✓	✓	
	Secondary/Complementary Uses (Community Facilities, Sport & Entertainment)	✓	<b>√</b>	✓	✓	

DETAILED USE SPLIT				
MUR: Mixed Use Residential	Uses Mix	GFA Split	Allowed Floor Location	
Commercial**: Commercial-Retail, Commercial-Office	✓	2.50 % max	Ground level, podium & podium level, top floor level	
Residential (Flats, Apartments)	<b>√</b> *		All	
Hospitality (Hotels, Serviced Apartments)	<b>√</b>	80 % min	All Semi-public /publicly accessible facilities (e.g. commercial space) at ground level, podium & podium level, top floor level	
Secondary/ Complementary Uses	✓	20% max	Podium / Top level	

Uses mix: ☑ Required; ✓ Allowed; ➤ Not allowed;

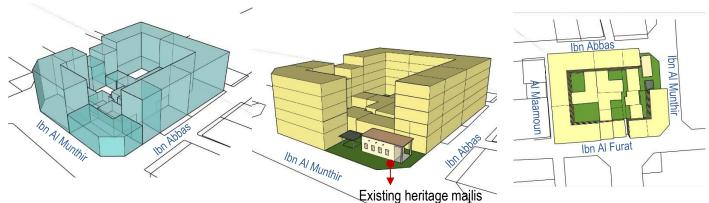
\* In Mixed Use Residential, the required Residential Use Type can be substituted with Hospitality Use Type (e.g. hotel, serviced apartment);

\*\* In Mixed Use Commercial, mixing between Commercial Uses only (Retail & Office) is allowed and this already fulfils the requirement 2 mix

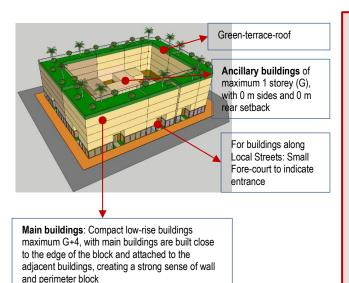
SPECIFIC USE REGULATIONS				
Permitted uses	See Permitted Uses Table (page 4)			
Recommended Uses	Type of commercial in MUR: Domestic or Local Commercial- Retail (ie.convenient store, hair-dresser, salon, tailor, specialty shop, laundry, bakery, cafe etc)			
Not permitted uses	All other uses not listed in the General Permitted Uses Table (e.g. garage/car repair/heavy industry etc)			
Active Frontage Uses	Percentage: For marked-sides as Active Frontages, min. 60% frontage required as Active Uses			
	Retail, Shops, Food and Beverage (F&B), Offices, Services, Hotels, Government Offices, Clinics, Community Centres, Libraries, etc			



# BUILDING ENVELOPE & MASSING ILLUSTRATION



### BUILDING TYPOLOGY: ATTACHED LOW RISE BUILDING & COURTYARD/



Interventions for Regeneration Zone:

- For existing old buildings (e.i. traditional vernacular) that still intact and buildings with architectural significance:
  - Retain and upgrade the original and significant characteristics as much as possible (morphology, scale, urban grain, courtyard typology, building foot print, architecture style, etc);
- o Enhance the original Qatari Vernacular or Early Modern (Doha Art Deco) Style
- Allow partial redevelopment and intensification from the original courtyard houses: max.additional 3 storey (G+4= 5 storey) for minimum plot size of 300 sqm
- 2. For existing early modern buildings with no architectural significance:
- Allow for full-fledge reconstruction/redevelopment up to maximum height, but maintain the courtyard typology (if any) or design a courtyard typology;
- o Recreate from the original building's foot-print, as much as possible
- Enhance the original style (whether Qatari Vernacular or Early Modern Style (Doha Art Deco)
- 3. For new development on vacant land:
- Design a courtyard typology building
- o Design bulk massing as per regulations
- o Adopt Qatari Vernacular or Early Modern (Doha Art Deco) Style
- 4. Adaptive re-use

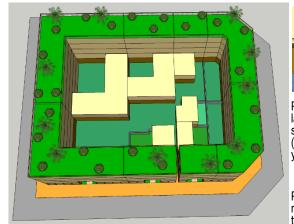
## **BLOCK FORM REGULATIONS**

BULK REGULATIONS				
Uses (as per Zoning Plan)	MUR: Mixed Use Residential			
Height (max) (for plots ≤ 300 sqm, refer to Block Massing Plan)	G+4	20.7 M (max)		
FAR (max) (for plots ≤ 300 sqm, refer to Block Massing Plan)	4.00 (+ 5 % for corner lots			
Building Coverage (max)	85%			
MAIN BUILDINGS				
Typology	Attached-Low Rise with	Courtyard		
Building Placement	Setbacks as per block plar	1:		
	Main buildings:  • 0m front; 0 m side; 0m r	rear		
Build to Line (a set building line on a plot, measured parallel from the front and/or comer side plot line, where the structure must be located. The building facade must be located on the build-to line)	100% of 0 m front setback	(mandatory)		
Building Depth (max)	10 m (single-aspect buildir 15 m (double-aspect buildi			
Building Size	Fine grain;  10 m maximum building length; or  Create a modular extern expression of fasade, w maximum 10 m wide, if is long stretched	nal <i>v</i> ith		
Primary Active Frontage	As indicated in the plan			
Frontage Profile	Small Fore-court to indicentrance	ate		
Basement; Half- Basement (undercroft)	<ul><li>Allowed</li><li>0 m setbacks</li><li>0.5 m maximum height level (undercroft)</li></ul>	from street		
ANCILLARY BUILDINGS				
Height (max)	G			
Setbacks	0m side 0m rear			
Building Depth (max)	7.5 m			

SITE PLANNING	
Plot Size for Subdivision	Minimum 300 sqm
Small Plot	<ul> <li>Minimum plot size of 300 sqm will allow to reach G+4, with provision of 1 undercroft and 1 basement for car parking.</li> <li>For plot sizes &lt; 300 m2:         <p>Allowed to be developed up to the maximum parameters set in the plan, subject to possibility of providing required parking on site     </p></li> </ul>
Open Space (min)	5%
ACCESSIBILITY AND CO	NNECTIVITY
Pedestrian Entry Point	As indicated in the plan
Vehicle Access Point	As indicated in the plan
Recommended Public Access on Private Plot	n/a
PARKING	
Location	On-site parking/ undercroft/ basement/ podium parking/ Multi-Storey Car Park (MSCP) for plot size > 2000 sqm
Required Number of Spaces	As per general MSDP Car Parking Regulations
Parking Waiver	<ul> <li>30% reduction in parking provision requirement;</li> <li>Relaxation for plots ≤ 350 sqm, provided all safety measures are fulfilled as per Qatar Parking Design Manual-QPDM (refer to page 4 for details):</li> <li>1)Allowable stall parking dimension of 2.5m x 5.5 m</li> <li>2)Allowable single driveway (not ramp) provision of 3.5m width to the rear on-site parking</li> </ul>

- All new development should follow the regulations.
- For existing buildings: the setbacks and heights are indicative, for retrofitting /alteration/ modification changes should not exceed the existing massing.
- For existing buildings which are still new and/or in good condition, it is recommended only to add the required frontpart of the building (eg. light structure podium) as per indicated set back and build-to-line (which is zero setback) in the plan

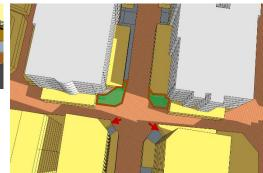
## LANDSCAPE & ACTIVATE CHAMFER-SIDE AT THE INTERSECTION





Provision of 'green' on the landscaped forecourt (local streets) and court-yard (ie.central/sides/rear court-yard)

Provision of green terrace roof garden (min. 50% of the area)




Activate chamfer-sides by provision of openings (windows, doors), entrance for people or landscaped gardens

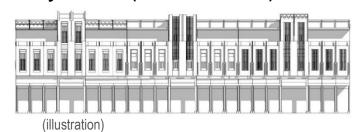
## RECOMMENDED ARCHITECTURAL STYLES

## Qatari Vernacular\*



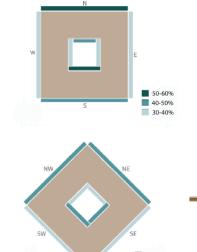



# Early Modern (Doha - Art Deco)\*





## WINDOW-TO-WALL RATIOS





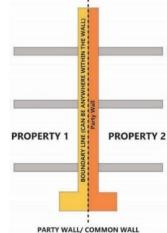




## STANDARDS

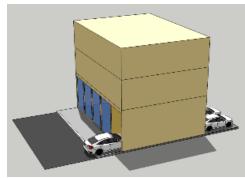
ARCHITECTURAL STANDARD				
Architectural Theme/ Style	Qatari Vernacular Style or Early Modern (Doha Art Deco), depend on the existing original style			
	(* Refer the details to the Townscape & Architectural Guidelines for Main Streets in Qatar)			
Exterior expression	Clear building expression of a base, a middle and a top			
	The Base Part (Ground Floor):     should clearly be expressed (eg. with architrave or corniche ornament)			
	The Middle Part: Should adopt local rooted architectural language for its elements such as openings, shutters, balconies, bays etc. Should reveal the external expression of each storey			
	The Top Part should be marked by parapet or entablature			
Minimum Building separation	6 m between two buildings with facing non-habitable rooms     8 m between two buildings with a facing non-habitable room and a facing habitable room     12 m between two buildings with facing habitable rooms			
Party-Wall / Common Wall	The attached building's parts should have its own wall and foundation and comply to the standard of construction and fire-safety			
Floor height (maximum)	Slab to slab height (mid-point):     Ground floor: 5 m     Ground floor with mezzanine: 6.5 m     Typical floors (residential and other): 3.50 m     Ground floor ancillary building: 3.50m			
Building Orientation	All the fasade's elements (windows, doors, balcony, bay window, etc) should respect the streets based on their hierarchy.     Primary fasade should orientate to the highway /expressway/ collector/ arterial streets.			
Active frontage features	Entrances, <i>madkhal</i> , lobbies, window openings, arcades, porches etc			
Active chamfer at the intersection	The chamfer side should be activated by providing main access for people and designing active frontage/fasade or small landscaped area with public			

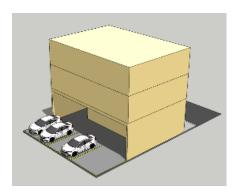
	facilities such as benches, public art, small lawn area, etc		
Building Material	Avoid excessive use of glass-wall     Use the low environmental impact materials, that conform to ISO 14025, 14040, 14044, and EN 15804 or ISO 21930		
Window-to-Wall Ratios	Refer to the diagrams		
LANDSCAPE STANDARD			
Forecourt	For buildings along the secondary streets, the forecourts should have small green space for landscape		
Barrier/fences	Street side: not allowed Sides and rear: transparent where possible; maximum height 2.5 m		
Green Roof	50% area of the podium and the roof- top should be landscaped with dominant soft-scape (trees, plants, urban farming etc)		
ACCESSIBILITY STANDAR	RD		
Pedestrian access	<ul> <li>Main building entrances should be oriented to the side indicated on the plan.</li> <li>Pedestrian Access on the plan indicates the side for main pedestrian access, not the approximate location</li> </ul>		
Vehicle egress and ingress	Main Vehicular Access on the plan indicates the side and approximate location of the access, subject to site planning and transportation constraints.		
SIGNAGE			
Style	Signage should be an integral part of the building fasade without background.		
-			



## **PARKING FORM & LOCATION OPTION**



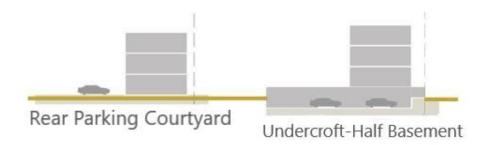




Parking at rear on small plots ≤ 350 sqm (illustration)

### Conditional Requirements for Relaxation on Plots ≤ 350 sqm:

- (a) The Owner/Developer to conduct a Parking Safety Audit as per QPDM and implement safety measures as suggested by the Safety Auditor;
- (b) Provide exclusive signage and pavement marking cautioning the motorists and facility users (as per QPDM);
- (c) Guidance on parking operations, accessible parking, pedestrian sidewalk to be adopted as per QPDM.
- (d) The parking facility to be managed by trained security personnel/traffic marshal, where possible;
- (e) Preferable use mechanical, automated, robotic parking systems, where possible;
- (f) Use of Intelligent Transportation System technologies such as Variable Message Signage, etc, where possible.



## INCENTIVE

#### **Incentive Scheme**

Provision of **Privately Owned Public Space – POPS** such *sikka*, pedestrian walkway, public plaza, pocket garden, and Community Facility: Additional floor area of 5 m2 for every 1 m2 provision, up to maximum 10% of total GFA

#### Provision of Shared Public Parking:

Additional floor area of 50 m2 for provision of each one (1) shared-car parking space, up to maximum 10% of total GFA

## PERMITTED USES TABLE

	Type and category	COM	MUC	MUR	RES	Code	Use
	Type and category	COM	IVIOC	MOIX			
COMMERCIAL							
	Convenience	<b>✓</b>	<b>√</b>	<b>√</b>	✓		Food, Beverage & Groceries Shop
	Comparison/Speciality	<b>√</b>	<b>√</b>	<b>√</b>	*		General Merchandise Store
		<b>√</b>	<b>√</b>	✓	×		Pharmacy
RETAIL		<b>√</b>	<b>√</b>	<b>√</b>	*		Electrical / Electronics / Computer Shop
	<u> </u>	<b>√</b>	<b>√</b>	✓ ✓	*		Apparel and Accessories Shop
R	Food and Beverage	✓ ✓	✓ ✓	<b>✓</b>	<b>√</b>		Restaurant
		<b>✓</b>	<b>✓</b>	<b>✓</b>	<b>✓</b>		Bakery
	Changing Malla	<b>∨</b>	<b>∨</b>				Café
	Shopping Malls	<b>∨</b>	×	×	×		Shopping Mall
	E-charging Stations Services/Offices	<b>V</b> ✓	<b>^</b>	<b>~</b>	×		E-charging Station Personal Services
OFFICE	Services/Offices	<b>V</b> ✓	<b>∨</b>	<b>∨</b>	×		Financial Services Financial Services and Real Estate
ᄩ			<b>✓</b>	<b>✓</b>	×		Professional Services
0				•			Professional Services
		T				DENTIAL	
	Residential	×	<b>✓</b>	✓	✓		Residential Flats / Apartments
					HOSF	PITALITY	
	Hospitality accommodation	✓	✓	✓	×		Serviced Apartments
		✓	✓	✓	×	2202	Hotel / Resort
		_	SI	COND	ARY / (	COMPLE	MENTARY
	Educational	×	✓	✓	✓		Private Kindergarten / Nurseries / Child Care Centers
		✓	✓	✓	×		Technical Training / Vocational / Language School / Centers
		×	✓	✓	×		Boys Qur'anic School / Madrasa / Markaz
		×	✓	✓	×	1022	Girls Qur'anic School
	Health	✓	✓	✓	×	1102	Primary Health Center
COMMUNITY FACILITIES		✓	✓	✓	×	1103	Private Medical Clinic
늘		✓	✓	×	×		Private Hospital/Polyclinic
S		✓	✓	✓	✓	1105	Ambulance Station
F/		✓	✓	×	×	1106	Medical Laboratory / Diagnostic Center
Ě	Governmental	×	✓	*	×	1201	Ministry / Government Agency / Authority
S		×	✓	*	*		Municipality
M		✓	✓	<b>✓</b>	*		Post Office
Ö		✓	✓	<b>✓</b>	<b>✓</b>		Library
	Cultural	✓	✓	✓	×		Community Center / Services
		✓	✓	✓	×		Welfare / Charity Facility
		✓	✓	*	×		Convention / Exhibition Center
		✓	✓	✓	✓		Art / Cultural Centers
	Religious	✓	✓	✓	×	1406	Islamic / Dawa Center
Þ	Open Space & Recreation	<b>√</b>	✓	✓	✓		Park - Pocket Park
Æ		<b>√</b>	✓	×	×	1504	Theatre / Cinema
Ź		✓	✓	✓	✓		Civic Space - Public Plaza and Public Open Space
TA		✓	✓	✓	✓		Green ways / Corridirs
ER	Sports	×	✓	✓	×		Tennis / Squash Complex
k		×	✓	✓	✓	1609	Basketball / Handball / Volleyball Courts
DE		×	✓	✓	✓		Small Football Fields
SPORTS AND ENTERTAINMENT		×	<b>√</b>	✓	<b>√</b>		Jogging / Cycling Track
3		✓	<b>√</b>	✓	✓		Youth Centre
)RI		*	<b>√</b>	<b>√</b>	×	1612	Sports Hall / Complex (Indoor)
)PC		<b>✓</b>	<b>√</b>	<b>√</b>	<b>√</b>		Private Fitness Sports (Indoor)
	<u> </u>	<b>√</b>	<b>√</b>	✓	✓		Swimming Pool
ER	Special Use	<b>√</b>	<b>√</b>	×	×		Immigration / Passport Office
OTHER		<b>√</b>	<b>√</b>	*	×		Customs Office
0	Tourism	✓	✓	×	×	2203	Museum

- Supporting uses serves only to the primary use should not be regarded as a separate use. Therefore, their floor area calculation should be included in the GFA of the primary use (e.g. gym facility for residents in an apartment building should be calculated in the Residential GFA, or facilities of a hotel for guests should be calculated in Hospitality GFA).
- Unlisted uses in the table are categorised as non-permitted uses, especially the hazardous/ polluted uses (e.g car repair shops, industries, polluted-workshops, etc).
- Similar uses to the permitted uses in the table will be regarded as conditional cases